### **CURRENT CONCEPT PLAN**

#### **OVERALL**

Municipal offices: 7,500sf

<u>Community Center Building:</u> 15,000 sf (kitchen, gym, storage, restrooms/lockers, etc.)

**Townhomes**: 40 total

(25'x125' lot with 2 car rear loaded garages and 2 car rear driveways off alley)

**Apartments:** 138

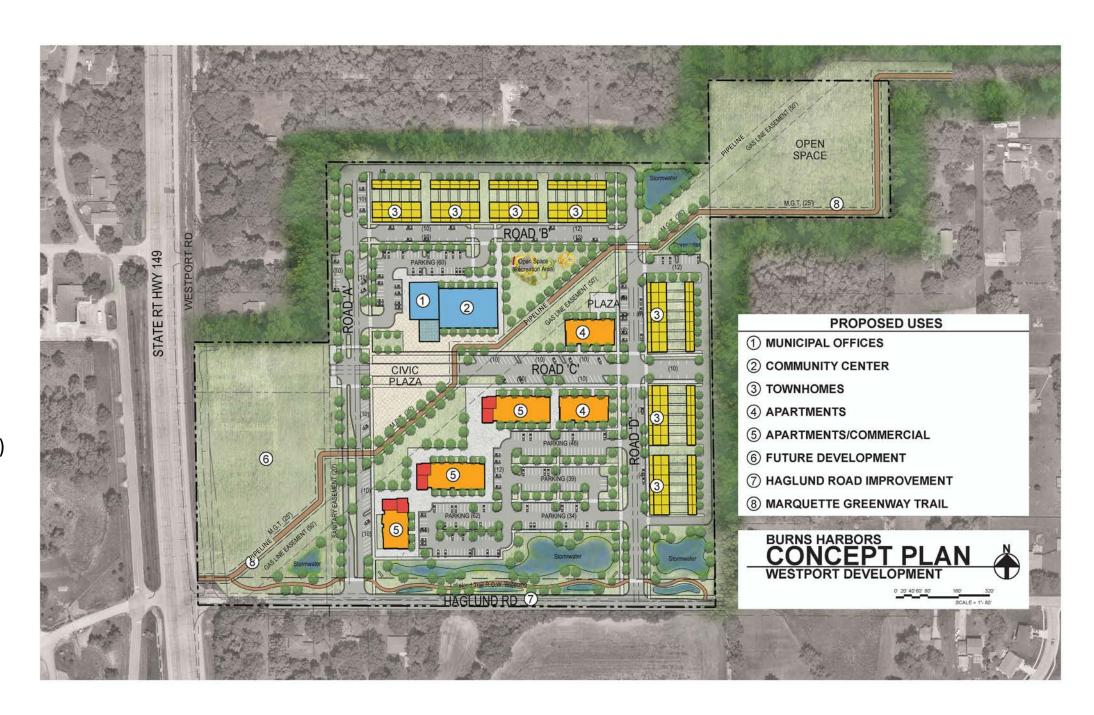
(located in 5 buildings, 3 stories each)

Commercial space: 5,832sf total

(Located on lower level of 3 apartment buildings)

Parking: 628 total,

(153 on-street, 275 lots, 200 townhomes)







### OPEN SPACE & TRAILS

**OVERALL: 9.4 ACRES (27.97%)\*** 

**LAKELAND TRAIL:** 1.80 acres (5.32%)

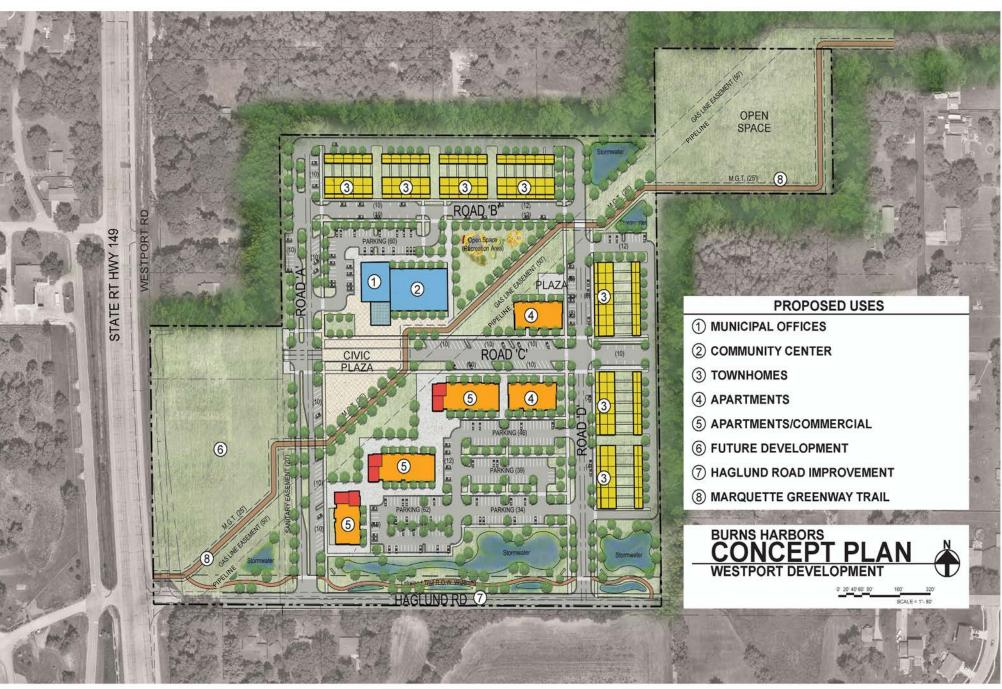
**OPEN SPACE:** 3.50 acres (10.38%)

**GASLINE:** 1.74 acres (5.16%)

**STORMWATER:** 2.40 acres (7.11%)

\*Marquette Greenway Trail: 1.46 acres (not included as it is an <u>easement</u> on Lots)









### **CIVIC PLAZA**

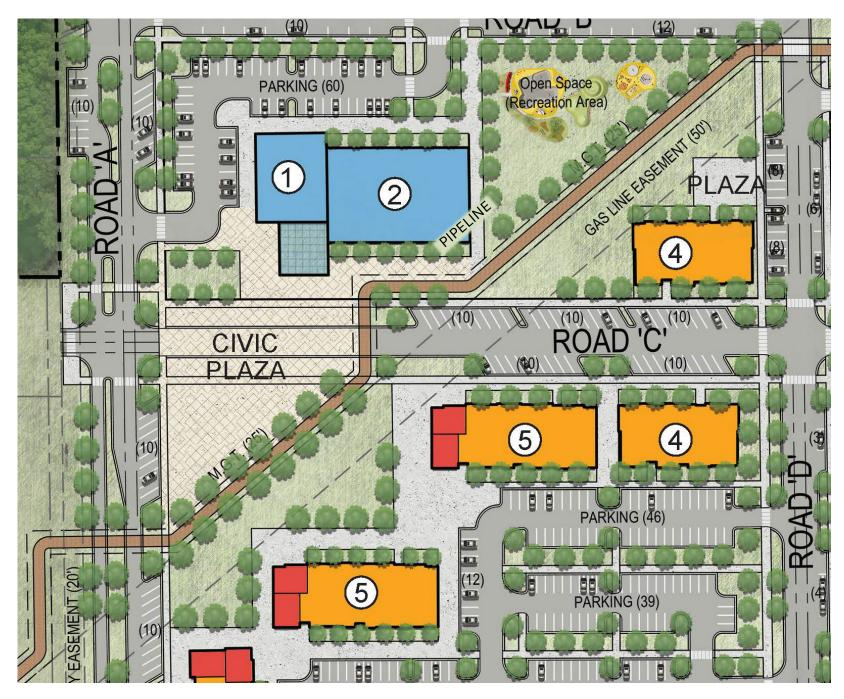




### APARTMENTS/COMMERCIAL











### **EAST SINGLE-FAMILY TOWNHOMES**





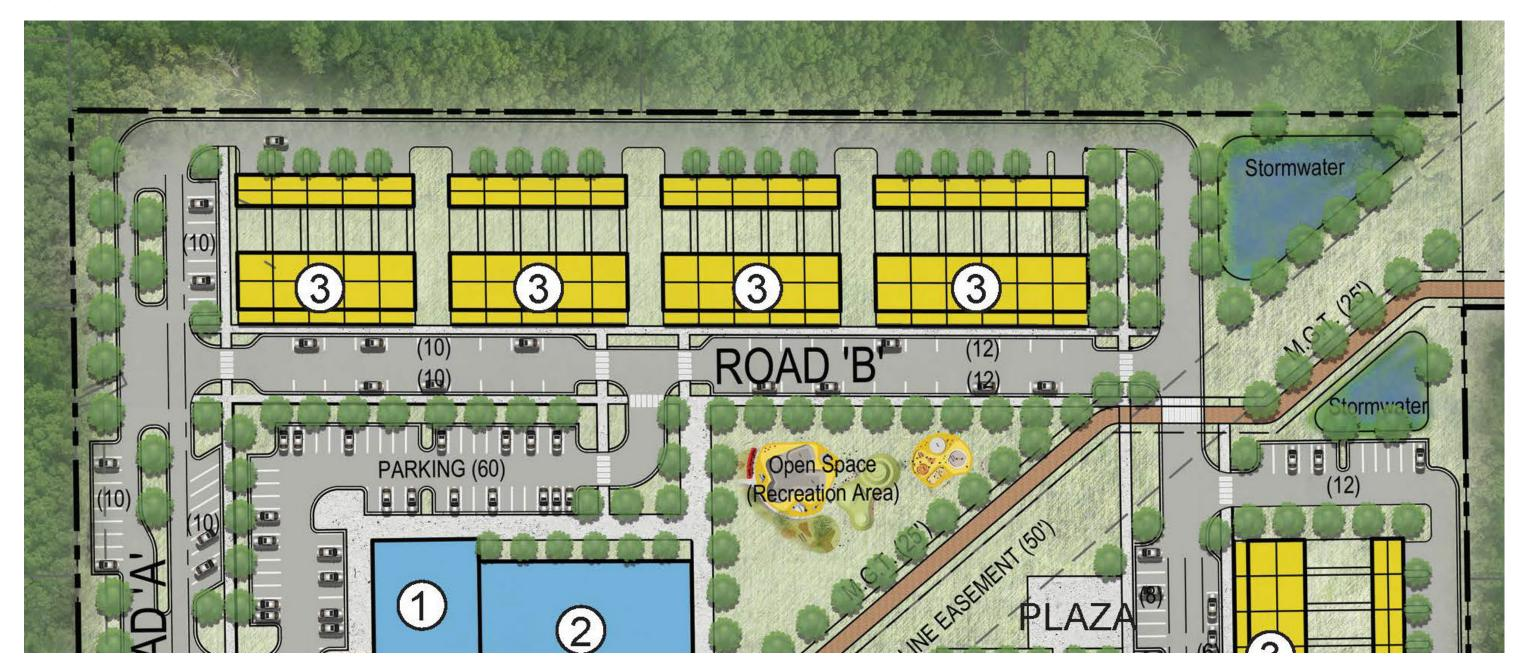








**NORTH SINGLE-FAMILY TOWNHOMES** 







### **FUTURE WEST DEVELOPMENT PARCEL**



